Wakefield Police Department

est. 1868





Steven A. Skory Chief of Police



Monthly Report for November 2019

Prepared by Sgt. Jon P. Burnham



WAKEFIELD POLICE DEPARTMENT OFFICE OF THE CHIEF



Steven A. Skory Chief of Police One Union Street, Wakefield, Massachusetts, 01880

November 2019 Highlights

On November 1st we received a report from Walgreens that a male party had removed the cash drawer from a front register and ran out the front door. The male party was described as a white male wearing a black sweatshirt and gray sweat pants. Responding units conducted a thorough search of the area and were unable to locate the suspect. Walgreens was able to provide video footage and still images were added to our roll call system. Several days later Officer Matt Warren was on patrol when he observed a male party in the area of Farmland that had a similar appearance to the suspect. When he circled back the party had left the area, however, he was able to confirm his identity as a local resident. The following day Officer Warren and Detective Ken Silva responded to the last known residence for this individual. A family member answered and they were allowed in. During this time, Detective Silva observed evidence of the crime. These items have been secured for processing. The male party has not returned, however, there are strong leads in this case that we believe will result in prosecution.

On November 4th Officer Michael Wilson was traveling east on Water Street during the early morning hours when he observed a vehicle traveling in the opposite direction without its headlights illuminated. He immediately turned around and attempted to conduct a stop. The vehicle made a sharp right turn onto Preston Street and continued at a high rate of speed. The operator turned into a driveway while keeping all lights off. He then spoke to the female operator who had no connection to this residence. After further investigation, the female out of Lynn was charged with Operating with a Suspended License, Failure to Stop for Police, and Possession of an Open Container of Alcohol in a Motor Vehicle.

On November 6th Officer John Whaley was on patrol on Audubon Road when his attention was drawn to a Nissan Altima that had its front bumper dragging along the roadway and the windows appeared to have an illegal tint. He proceeded to conduct a stop on the ramp at Exit #42. As he spoke with the occupants was able to detect a strong odor of marijuana emanating from the vehicle. He then observed multiple items of clothing, all of which still had price tags, many were still on hangers, and several still had security tags. After further investigation, it was determined that these individuals had just left Market Street. Officer Whaley then requested Lynnfield Police meet him at several store locations. They were able to match video that clearly showed a male and female engaging in retail theft. The two are facing multiple criminal charges with a total estimated merchandise value of over \$3,600.

On November 27th officers were dispatched to Butternut Road for a report of a disturbance where a male had armed himself with a knife and was threatening suicide. Upon arrival, they were met by a family member and were informed that the involved party had just left on foot. Officer set up a perimeter and immediately began a search. With the assistance of a State Police K-9 unit, they were able to locate the individual hiding in the woods behind some brush. Fortunately, the individual was no longer armed with a knife and was cooperative. He was taken to the hospital for further evaluation and assistance.

On November 22nd Lieutenant Joe Anderson and Officer Amy Rando assisted with another "Wakefield 101" event. It was a nice opportunity to engage with a few of our new residents and hand out some literature and souvenirs.

We once again participated in the "No Shave November" to help raise money for Cops for Kids with Cancer. We appreciate everyone's support and donations for this very worthy cause.

Respectfully Yours,

Steven A. Skory Chief of Police



Calls for Service



Call Reason:	Nov. '19	Oct. '19	Nov. '18	Gas / Light Department Call	4	10	10
				Gun Shots	0	0	1
911 Abandoned/Hang-up/Accident	27	39	16	Harassment/Threats/Phone/All	4	5	4
Alcohol / Liquor Law Violation	2	1	1	Internal Report	0	0	3
Alarm – Fire	8	11	8	Intelligence	4	4	2
Alarm - Burg / Hold Up / B & E	80	76	69	Larceny / Forgery / Fraud	18	27	15
Animal Calls	9	10	8	Lockout - House / M V	2	4	2
Arrest	1	1	0	Lost / Found / Safe Keeping	8	9	7
Assault	5	4	1	Medical Aid	165	179	145
Assist Citizen	10	5	6	Miscellaneous	3	3	3
Assist Other Agency	10	26	17	Missing Person / Runaway	1	3	3
Bomb Scare / Threat / Bombing	0	1	0	Mutual Aid	0	2	0
Burglary (Building) / B & E	2	3	3	M / V - Crash	57	52	49
Civil Fingerprinting	36	11	21	M / V - Abandoned	3	1	1
Check On Person / Location	56	83	83	M / V - Crash Police Vehicle	0	1	0
Cruiser Inspections	0	0	0	M / V - B & E / Larceny From	1	13	3
CIT Response	38	38	19	M / V - Disabled	10	10	16
CORI / RMV Dissemination Log	8	10	7	M / V - Repossession	6	5	5
Child Seat Safety	3	4	1	M/V Stop	457	496	335
Debris In Street	3	8	5	M / V - Theft	1	1	0
Details Needed	0	0	1	M / V - Theft	1	1	0
Detective Investigation	4	1	4	M / V - Violation	14	17	21
Disturbance	37	35	23	NEMLEC Callout	3	7	2
Domestic Issue	18	26	27	Notification	0	2	1
Directed Patrol	77	86	68	Drug Overdose (Suspected)	3	5	3
Directed Patrol Request	0	0	0	Gun Shots	50	56	39
D P W Call	5	23	20	Harassment/Threats/Phone/All	52	58	40
Escort / Transport	3	4	6	Internal Report	53	59	41
Fingerprinting	1	0	0	Intelligence	55	61	42
Fire - Auto / Bldg. / Other	7	7	11	Larceny / Forgery / Fraud	56	63	43
Fireworks Complaint	0	1	1	Police Weapon Discharged	0	0	0



Calls for Service cont...



<u>Call for Service:</u>	Nov. '19	<u>Oct.'18</u>	Nov.'18
Property Inspections	100	182	31
Public Records Request	28	31	13
Prisoner Transport	7	4	6
Railroad Complaint	0	3	3
Recovered Syringe	4	2	1
Request Police Officer	16	18	15
Restraining Order Service	12	5	3
Assist Schools	7	9	7
Sex Offenses - (All)	4	1	2
Solicitors	0	5	0
Summons / Warrant Service	20	4	8
Suspicious Activity	36	18	28
Threats	1	1	4
Traffic Services	13	13	15
Trash Dumping	1	1	1
Trespassing	4	5	0
Trespass Tow	1	0	0
Unwanted Person(s)	2	3	6
Vandalism	4	0	5
Void Citation	2	0	1
Warrant of Apprehension	0	2	2
Wires Down	3	9	5
Warrant Service	3	1	1
Totals:	1514	1718	1246



Offense Listing- M.G.L.

Massachusetts General Law Violations:



State Offenses:	Total:	DISORDERLY CONDUCT	1
		OUI-LIQUOR OR .08%	4
		OUI-LIQUOR OR .08%, 2ND OFFENSE	1
A&B	2	PROTECTIVE CUSTODY	1
A&B ON FAMILY OR HOUSEHOLD MEMBER	- 1	ALCOHOL IN MV, POSSESS OPEN CONTAINER	1
RESIST ARREST	1	Town by-law; Display of unauth	1
B&E FOR MISDEMEANOR	1	INDECENT A&B ON CHILD UNDER 14	1
LARCENY FROM BUILDING	1	LARCENY BY CHECK OVER \$1200 c2	1
LARCENY OVER \$250	1	WARRANT ARREST (ALL)	8
·	1	PHOTOGRAPH/VIDEO UNSUSPECTING	2
LARCENY UNDER \$250	1	INDECENT EXPOSURE	1
FIREARM, LARCENY OF	1	ANIMAL, CRUELTY TO	1
LARCENY UNDER \$1200	3	DOG/CAT, MOTORIST FL REPORT IN	1
MOTOR VEH, LARCENY OF	1	CONSPIRACY	1
FORGERY OF CHECK	1	Town by-law; Open container of Alcohol	2
UTTER FALSE CHECK	1	Town by-law; Violation Solicitor	2
LARCENY OVER \$1200 BY FALSE PRETENSE	1	UNLICENSED OPERATION OF MV	9
LARCENY OVER \$250	1	LICENSE SUSPENDED FOR OUI	2
CREDIT CARD FRAUD UNDER \$1200	1	LICENSE SUSPENDED, OP MV WITH	5
IDENTITY FRAUD	3	LICENSE SUSPENDED, OP MV WITH, SUBQ.	3
RECEIVE STOLEN PROPERTY +\$1200	1	REGISTRATION REVOKED, OP MV WITH	3
Destruction / Damage / Vandalize	1	REGISTRATION SUSPENDED, PERMIT OP.	1
TAGGING PROPERTY	1	LEAVE SCENE OF PERSONAL INJURY	1
VANDALIZE PROPERTY c266 §126A	1	LEAVE SCENE OF PROPERTY DAMAGE	8
DESTRUCTION OF PROPERTY -\$1200	1	STOP FOR POLICE, FAIL	1
MOTOR VEH, MALICIOUS DAMAGE TO	1	UNINSURED MOTOR VEHICLE	2
DRUG, DISTRIBUTE CLASS B, CRACK COCAINE	1		
FIREARM, STORE IMPROPER	1	Total Number of Offenses:	93



Offenses (IBR) By Month



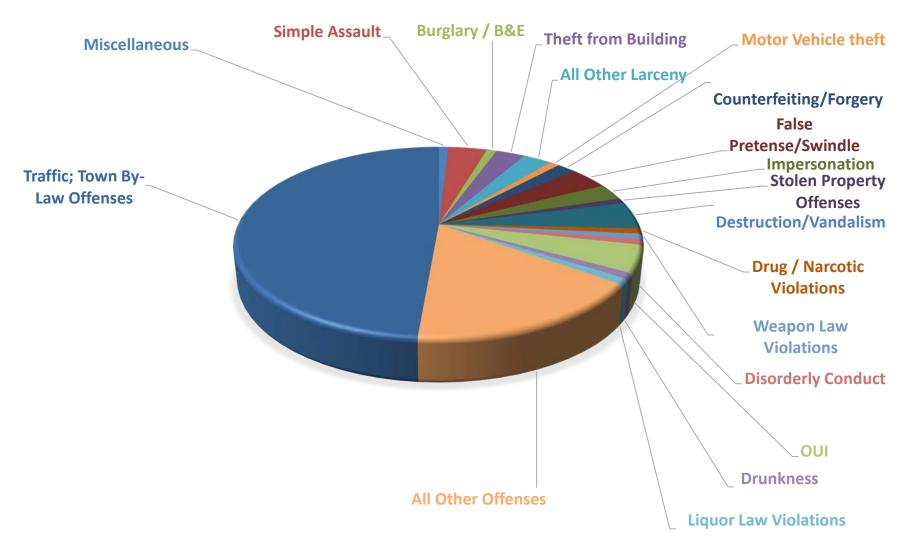
Offenses (IBR) for November 2019 # of Offenses: Simple Assault 4 Burglary / Breaking And Entering 1 Theft From Building 3 All Other Larceny 3 Motor Vehicle Theft 1 Counterfeiting / Forgery 2 False Pretenses / Swindle / Coerce Impersonation 3 **Stolen Property Offenses** 1 Destruction / Damage / Vandalize 5 Drug / Narcotic Violations 1 Weapon Law Violations 1 **Disorderly Conduct** 1 Driving Under The Influence 5 Drunkenness 1 **Liquor Law Violations** 1 All Other Offenses 18 Traffic, Town By-Law Offenses 53 Totals: 108



Incident Based Reporting



NOV. 2019 IBR GRAPH



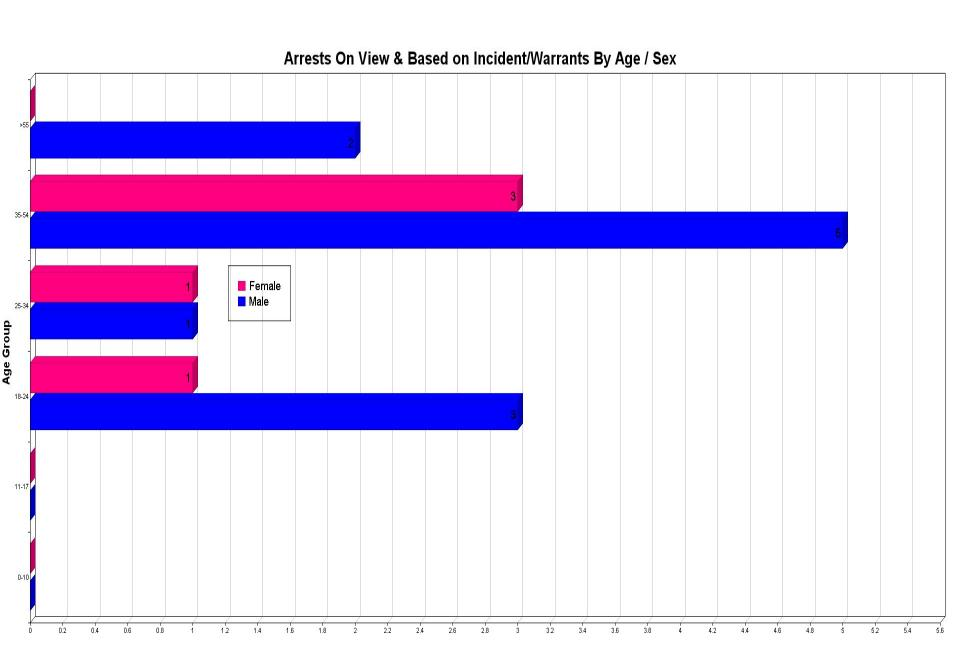


Arrest Totals



On View Arrests Based on Incident/Warrant by Race, Sex, and Age:

	00-10	11-17	18-24	25-34	35-54	> 55	TOTALS	Hispanic
Asian								
Female	0	0	0	0	0	0	0	0
Male	0	0	0	0	0	0	0	0
Unknown	0	0	0	0	0	0	0	0
Black								
Female	0	0	0	0	0	0	0	0
Male	0	0	1	0	0	0	1	1
Unknown	0	0	0	0	0	0	0	0
American Indian/Alaskan Native								
Female	0	0	0	0	0	0	0	0
Male	0	0	0	0	0	0	0	0
Unknown	0	0	0	0	0	0	0	0
N 11 11 11 11 11 11 11 11 11 11 11 11 11								
Native Hawaiian Or Other Pacific Islander	•					•		
Female	0	0	0	0	0	0	0	0
Male	0	0	0	0	0	0	0	0
Unknown	0	0	0	0	0	0	0	0
Unknown								
Female	0	0	0	0	0	0	0	0
Male	0	0	0	0	0	0	0	0
Unknown	0	0	0	0	0	0	0	0
Chinowh	O	O	O	O	O	U	O	O
White								
Female	0	0	1	1	3	0	5	0
Male	0	0	2	1	5	2	10	2
Unknown	0	0	0	0	0	0	0	0
		_		_			_	
Totals:	0	0	4	2	8	2	16	3



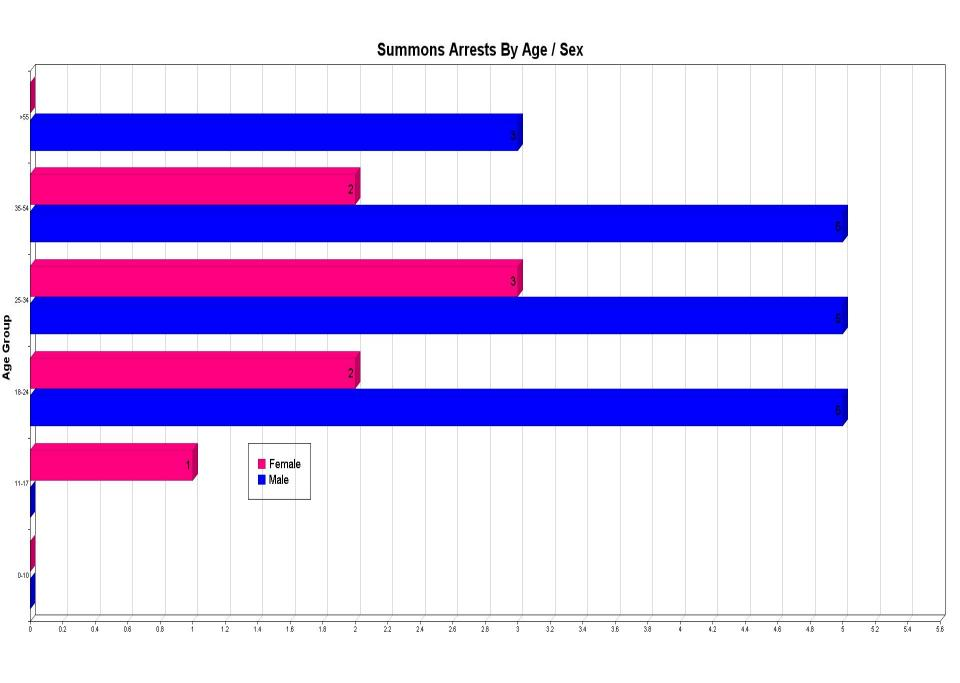


Summons to Court Totals



Summons Arrests by Race, Sex, and Age:

	00-10	11-17	18-24	25-34	35-54	> 55	TOTALS	Hispanic
Asian								
Female	0	0	0	0	0	0	0	0
Male	0	0	0	0	1	0	1	0
Unknown	0	0	0	0	0	0	0	0
Black								
Female	0	0	1	0	0	0	1	0
Male	0	0	3	0	0	0	3	0
Unknown	0	0	0	0	0	0	0	0
American Indian/Alaskan Native								
Female	0	0	0	0	0	0	0	0
Male	0	0	0	0	0	0	0	0
Unknown	0	0	0	0	0	0	0	0
Native Hawaiian Or Other Pacific Islander								
Female	0	0	0	0	0	0	0	0
Male	0	0	0	0	0	0	0	0
Unknown	0	0	0	0	0	0	0	0
Unknown								
Female	0	0	0	0	0	0	0	0
Male	0	0	0	0	0	0	0	0
Unknown	0	0	0	0	0	0	0	0
White								
Female	0	1	1	3	2	0	7	2
Male	0	0	2	5	5	3	15	6
Unknown	0	0	0	0	0	0	0	0
Totals:	0	1	7	8	7	3	26	9





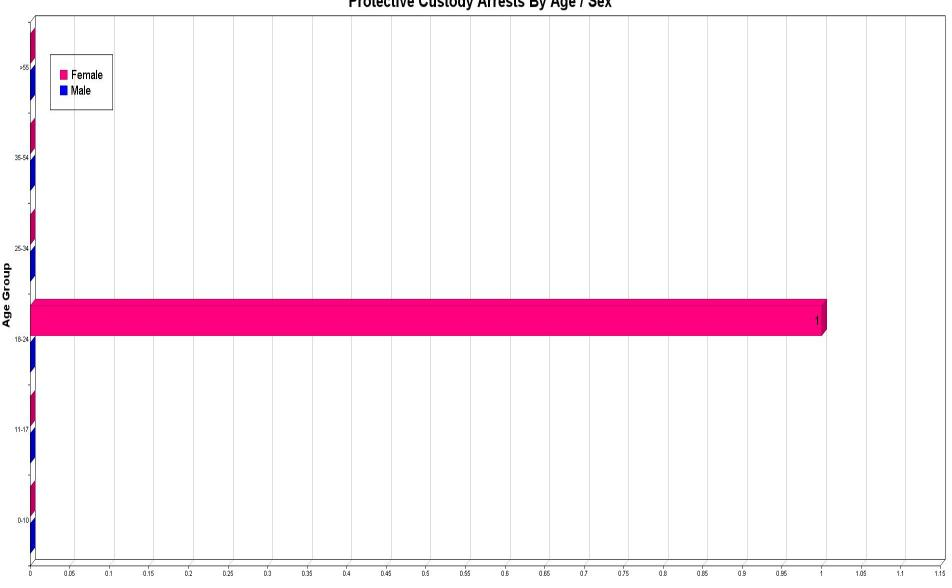
P.C. Arrests By Race, Sex and Age



Protective Custody Arrests by Race, Sex, and Age:

	00-10	11-17	18-24	25-34	35-54	> 55	TOTALS	Hispanic
Asian								•
Female	0	0	0	0	0	0	0	0
Male	0	0	0	0	0	0	0	0
Unknown	0	0	0	0	0	0	0	0
Black								
Female	0	0	0	0	0	0	0	0
Male	0	0	0	0	0	0	0	0
Unknown	0	0	0	0	0	0	0	0
American Indian/Alaskan Native								
Female	0	0	0	0	0	0	0	0
Male	0	0	0	0	0	0	0	0
Unknown	0	0	0	0	0	0	0	0
Native Hawaiian Or Other Pacific Islander								
Female	0	0	0	0	0	0	0	0
Male	0	0	0	0	0	0	0	0
Unknown	0	0	0	0	0	0	0	0
Unknown								
Female	0	0	0	0	0	0	0	0
Male	0	0	0	0	0	0	0	0
Unknown	0	0	0	0	0	0	0	0
White								
Female	0	0	1	0	0	0	1	0
Male	0	0	1	1	2	3	7	0
Unknown	0	0	0	0	0	0	0	0
Totals:	0	0	1	0	0	0	1	0

Protective Custody Arrests By Age / Sex





Property Loss Value By Property Type:



Property Loss Value by Property Type:

Automobiles \$ 48,950.00 Clothes/Furs \$ 7,561.00 Consumable Goods \$ 599.00 Drugs/Narcotics \$ 100.00 Firearms \$ 800.00 Household Goods \$ 1,000.00 Jewelry/Precious Metals \$ 4,375.00 Money \$ 16,073.00 Tools \$ 670.00 Vehicle Parts/Accessories \$ 70.00 Firearm Accessories \$ 20.00 Identity Documents \$ 60.00 Other \$ 1,110.00	Alcohol	\$ 17.00
Consumable Goods \$ 599.00 Drugs/Narcotics \$ 100.00 Firearms \$ 800.00 Household Goods \$ 1,000.00 Jewelry/Precious Metals \$ 4,375.00 Money \$ 16,073.00 Tools \$ 670.00 Vehicle Parts/Accessories \$ 70.00 Firearm Accessories \$ 20.00 Identity Documents \$ 60.00	Automobiles	\$ 48,950.00
Drugs/Narcotics \$ 100.00 Firearms \$ 800.00 Household Goods \$ 1,000.00 Jewelry/Precious Metals \$ 4,375.00 Money \$ 16,073.00 Tools \$ 670.00 Vehicle Parts/Accessories \$ 70.00 Firearm Accessories \$ 20.00 Identity Documents \$ 60.00	Clothes/Furs	\$ 7,561.00
Firearms \$ 800.00 Household Goods \$ 1,000.00 Jewelry/Precious Metals \$ 4,375.00 Money \$ 16,073.00 Tools \$ 670.00 Vehicle Parts/Accessories \$ 70.00 Firearm Accessories \$ 20.00 Identity Documents \$ 60.00	Consumable Goods	\$ 599.00
Household Goods \$ 1,000.00 Jewelry/Precious Metals \$ 4,375.00 Money \$ 16,073.00 Tools \$ 670.00 Vehicle Parts/Accessories \$ 70.00 Firearm Accessories \$ 20.00 Identity Documents \$ 60.00	Drugs/Narcotics	\$ 100.00
Jewelry/Precious Metals \$ 4,375.00 Money \$ 16,073.00 Tools \$ 670.00 Vehicle Parts/Accessories \$ 70.00 Firearm Accessories \$ 20.00 Identity Documents \$ 60.00	Firearms	\$ 800.00
Money \$ 16,073.00 Tools \$ 670.00 Vehicle Parts/Accessories \$ 70.00 Firearm Accessories \$ 20.00 Identity Documents \$ 60.00	Household Goods	\$ 1,000.00
Tools \$ 670.00 Vehicle Parts/Accessories \$ 70.00 Firearm Accessories \$ 20.00 Identity Documents \$ 60.00	Jewelry/Precious Metals	\$ 4,375.00
Vehicle Parts/Accessories\$ 70.00Firearm Accessories\$ 20.00Identity Documents\$ 60.00	Money	\$ 16,073.00
Firearm Accessories \$ 20.00 Identity Documents \$ 60.00	Tools	\$ 670.00
Identity Documents \$ 60.00	Vehicle Parts/Accessories	\$ 70.00
	Firearm Accessories	\$ 20.00
Other \$ 1,110.00	Identity Documents	\$ 60.00
	Other	\$ 1,110.00

Total Monetary Loss:

\$ 81,405.00



Weapons (s) Involved in Offense:



Type of Weapons Used in Offenses:

Total Occurrences:	109	100.00%
None	103	94.50%
Asphyxiation (Drown/Strangle/Suffocate/Gas)	1	0.90%
Personal Weapons (Hands/Feet/Etc)	4	3.70%
Handgun	1	0.90%



Crash Locations:



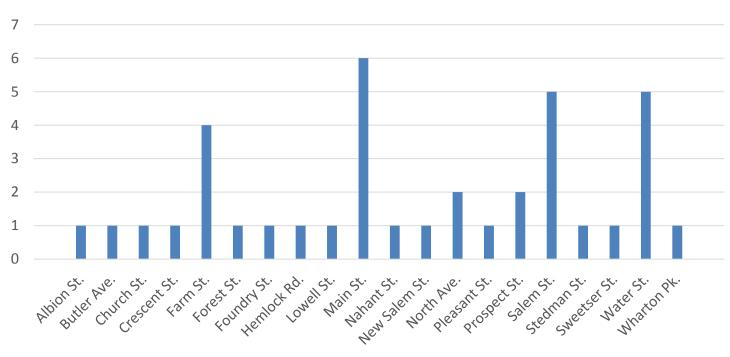
Street/Location:	<u>Injuries</u>	<u>Fatalities</u>	<u>OUI Invld.</u>	<u>Pedestrian</u>	Bicyclists	# of Accidents
ALBION ST	1	0	0	0	1	1
BUTLER AVE	0	0	0	0	0	1
CHURCH ST	1	0	0	0	0	1
CRESCENT ST	0	0	0	0	0	1
FARM ST	3	0	0	0	0	4
FOREST ST	1	0	0	1	0	1
FOUNDRY ST	0	0	0	0	0	1
HEMLOCK RD	0	0	0	0	0	1
LOWELL ST	0	0	0	0	0	1
MAIN ST	0	0	0	0	0	6
NAHANT ST	0	0	0	0	0	1
NEW SALEM ST	2	0	0	0	0	1
NORTH AVE	6	0	0	0	0	2
PLEASANT ST	0	0	0	0	0	1
PROSPECT ST	0	0	0	0	0	2
SALEM ST	3	0	0	0	0	5
STEDMAN ST	0	0	0	0	0	1
SWEETSER ST	0	0	0	0	0	1
WATER ST	0	0	0	0	0	5
WHARTON PARK	1	0	0	1	0	1
Totals:	18	0	0	2	1	38



Crash Location Graph:



Crash Locations November 2019

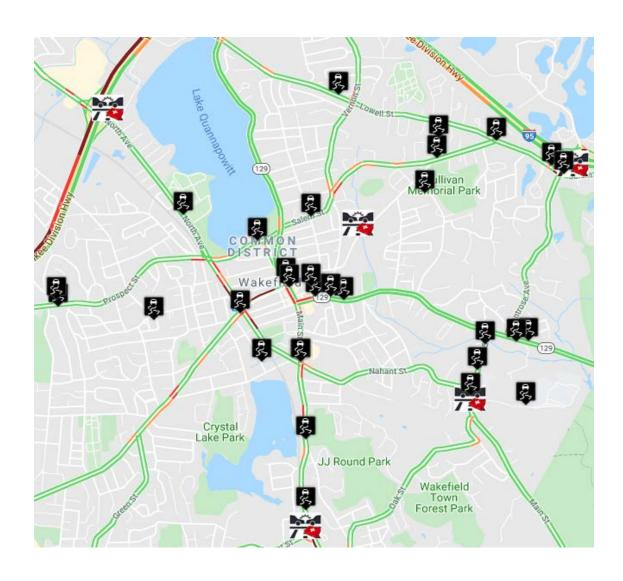


■ Crash Locations November 2019



Crash Location Map:







Motor Vehicle Violations:



State Law:	Fine Total:	Civil:	Written Warnings:	Arrests:	Criminal App.	Totals:
272 / 80H/A	\$ -	1	0	0	0	1
540 / 4.04	\$ 35.00	1	0	0	0	1
540CMR205	\$ -	0	2	0	0	2
540CMR2207	\$ 35.00	1	0	0	0	1
540CMR224	\$ -	0	1	0	0	1
89 / 11	\$ -	0	1	0	0	1
89 / 2	\$ -	0	3	0	0	3
89 / 4A	\$ 210.00	2	9	0	1	12
89 / 8	\$ 80.00	1	15	2	1	19
89 / 9	\$ 210.00	3	36	0	0	39
90 / 10	\$ -	0	0	0	9	9
90 / 11	\$ -	2	8	0	1	11
90 / 13	\$ -	0	1	0	0	1
90 / 13A	\$ -	0	3	0	0	3
90 / 13B	\$ -	0	1	0	0	1
90 / 14	\$ -	0	1	0	0	1
90 / 16	\$ -	0	3	0	1	4
90 / 17	\$ 1,470.00	8	37	0	0	45
90 / 18	\$ 270.00	2	21	2	2	27
90 / 19	\$ -	0	1	0	0	1
90 / 20	\$ 330.00	6	32	0	3	41
90 / 23	\$ -	0	1	2	11	14
90 / 24	\$ -	0	0	6	2	8
90 / 241	\$ -	0	0	1	0	1
90 / 25	\$ -	0	0	1	0	1
90 / 26A	\$ -	0	1	0	0	1
90 / 34J	\$ -	0	0	0	1	1
90 / 6	\$ 80.00	2	12	0	2	16
90 / 7	\$ 40.00	2	11	1	0	14
90/9	\$ 210.00	2	8	0	0	10
90 / 9A	\$ 255.00	1	0	0	0	1
90 / 9D	\$ -	0	4	0	2	6
Law violation not entered	\$ -	0	1	0	0	1
Totals:	\$ 3,225.00	34	213	15	36	298



Citation Statistics:



Citation Type:

Arrest:	9	3.9%
Civil:	27	11.7%
Complaint:	20	8.7%
Warning:	175	75.8%
Method of Measurement:		
Speed measured by Radar:	62	26.8%
Speed Not Measured:	169	73.2%
Accident Occurred:	1	0.4%

Average speed (charged): 47MPH
Average speed limit: 29MPH

Average MPH over speed limit: 17MPH



Citation Map:



