Wakefield Police Department

est. 1868





Steven A. Skory Chief of Police



Monthly Report for March 2020

Prepared by Sgt. Jon P. Burnham



WAKEFIELD POLICE DEPARTMENT OFFICE OF THE CHIEF

One Union Street, Wakefield, Massachusetts, 01880



Steven A. Skory
Chief of Police

March 2020 Highlights

On March 4, Officer Jeanette DeMasi was monitoring traffic on Lowell Street when she observed a white Honda Civic that had illegal aftermarket fog lights. She ran a registry check of the license plate which came back to a green Acura TL. She was able to catch up to the vehicle in the area of Walden Road where she conducted a stop. As she spoke with the male operator, Officer Carman observed an open beer can in the area of the passenger. Further investigation revealed that the vehicle was uninsured, improper plates had been attached and the operator did not have a valid license. The operator is facing multiple motor vehicle charges.

On March 8, Officer DJ Morales was monitoring traffic on North Avenue when he observed a grey Chevy Equinox traveling at a speed of 45 MPH in a 30 MPH zone. He conducted a stop in the area of Prospect Street and approached the vehicle. He spoke with the male operator who advised that he did not have a valid license or registration. Further queries revealed that the vehicle was not properly insured. The operator is facing several motor vehicle offenses.

On March 10, officers were dispatched to the Produce Connection at 96 Audubon Road for a report that an employee had stabbed another employee after an argument and fled the area on foot towards the end of Audubon Road. Officers quickly set up a perimeter and spoke with key witnesses. K-9 units were requested as well as the Massachusetts State Police Air Wing. Unfortunately due to poor visibility, the Air-Wing was unable to deploy. However, two K-9 units arrived quickly and began a search that was supported by Officer Matt Chambers. After walking through a thick and deep marsh area, the suspect was located and taken into custody without incident. The State Troopers and Officer Chambers were soaked and extremely cold as they exited the area. Job well done by all in a very difficult and dangerous situation.

On March 19, we received a report from a mother who reported her two daughters were taken by their father who does not have parental custody. Officers quickly began attempts to locate the father. Within a short period, they were able to make contact with the father and were able to have him agree to return the children to the mother at our Public Safety Building. The transfer was completed without incident and the case is still being worked through.

We would like to thank the Wakefield Alliance Against Violence for another great "White Ribbon" event this year. This always brings to light the extremely important topic of domestic violence, something that we strive to reduce each year. With the efforts of Officer Amy Rando, our entire staff, and our partnership with RESPOND, we are always working to provide the best support possible for all victims.

We would also like to thank the Human Rights Commission for a powerful "International Women's Day" panel discussion. All of the speakers were excellent and were able to speak from diverse backgrounds. They were able to communicate many of the issues and challenges that remain in society today, while at the same time articulating what has worked for them to overcome some of these barriers.

Finally, we have worked diligently and carefully though the current Covid-19 pandemic. This is not an easy time for anyone, especially for nurses, doctors, and first responders. Our officers have handled the situation extremely well so far. We will get through these challenging times while continuing to meet the essential needs of our community. There has been a tremendous amount of cooperation from our citizens and we greatly appreciate all of their support.

Respectfully,

Steven A. Skory Chief of Police



Calls for Service



Call Reason:	March '20	Feb. '20	March '19	Harassment/Threats/Phone/All	6	5	8
			<u></u>	Protection Order Violation	1	0	0
911 Abandoned/Hang-				Internal Report	3	0	0
up/Accident	40	42	28	Intelligence	0	1	3
Alcohol / Liquor Law Violation	0	1	0	Larceny / Forgery / Fraud	30	32	14
Alarm - Fire	3	11	7	Lockout - House / M V	0	4	4
Alarm - Burg / Hold Up / B & E	57	53	53	Lost / Found / Safe Keeping	10	5	6
Animal Calls	10	14	14	Medical Aid	148	130	161
Arrest	0	3	4	Miscellaneous	0	3	1
Assault	5	3	5	Missing Person / Runaway	6	2	2
Assist Citizen	7	6	7	M / V - Crash	33	38	66
Assist Other Agency	10	18	14	M / V - Abandoned	1	1	1
Burglary (Building) / B & E	5	4	1	M / V - Crash Police Vehicle	1	1	4
Civil Fingerprinting	1	1	0	M / V - B & E / Larceny From	2	2	0
Check On Person / Location	63	75	84	M / V - Disabled	6	6	16
CIT Response	18	47	35	M / V - Repossession	3	6	2
Complaint Against Officer/PD	1	0	0	M / V - Recovered Stolen	0	0	1
CORI / RMV Dissemination Log	12	12	9	M/V Stop	160	453	416
Child Seat Safety	3	7	10	M / V - Theft	0	1	1
Debris In Street	3	2	1	M / V - Theft	0	1	0
Detective Investigation	9	0	4	M / V - Violation	16	14	10
Disturbance	27	29	26	NEMLEC Callout	5	3	4
Domestic Issue	22	30	21	Notification	2	0	3
Directed Patrol	32	69	73	Drug Overdose (Suspected)	4	1	3
Directed Patrol Request	0	0	0	Officer Injured	3	0	0
D P W Call	6	4	3	Open Door/Window - Bldg Check	1	0	1
Drug Offense	1	0	2	Parking Issue	10	9	49
Escort / Transport	3	0	5	Protective Custody	0	1	0
Fire - Auto / Bldg. / Other	13	5	8	Police Equipment Problems	0	4	2
Fireworks Complaint	1	0	0	Property Inspections	166	159	- 52
Gas / Light Department Call	3	3	3	Specif			



Calls for Service cont...



<u>Call Reason:</u>	<u>March '20</u>	<u>Feb. '19</u>	<u>March '19</u>
Public Records Request	27	42	11
Prisoner Transport	4	9	16
Railroad Complaint	1	2	0
Recovered Syringe	2	0	1
Request Police Officer	13	13	14
Restraining Order Service	4	17	9
Assist Schools	3	6	17
Sex Offenses - (All)	1	1	1
Shoplifting	0	2	2
Snow Related Complaints	0	0	3
Summons / Warrant Service	6	12	20
Suspicious Activity	21	17	31
Threats	2	0	3
Traffic Services	3	7	7
Trash Dumping	2	1	0
Trespassing	7	2	7
Trespass Tow	0	4	2
Unwanted Person(s)	4	7	6
Vandalism	8	5	6
Void Citation	0	0	3
Warrant of Apprehension	0	2	1
Wires Down	3	2	7
Warrant Service	1	4	1
Total Offenses :	1084	1476	1415





State Offenses for March 2020:	# of Offenses:	RECEIVE STOLEN PROPERTY -\$1200	1
		VANDALIZE PROPERTY c266 §126A	5
A&B WITH DANGEROUS WEAPON	3	DESTRUCTION OF PROPERTY -\$1200	3
STRANGULATION OR SUFFOCATION	1	DRUG, DISTRIBUTE CLASS A	4
ASSAULT TO MURDER, ARMED	1	DRUG, DISTRIBUTE CLASS B	4
A&B	1	DRUG, POSSESS CLASS D	1
A&B DOMESTIC/HOUSEHOLD MEMBER	2	INDECENT A&B ON CHILD UNDER 14	1
ASSAULT & BATTERY ON INTIMATE	1	FIREARM, STORE IMPROP	1
WITNESS/JUROR/POLICE/COURT OFFICER	1	OUI-LIQUOR OR .08%	1
THREAT TO COMMIT CRIME	1	PROTECTIVE CUSTODY	1
THREAT TO COMMIT CRIME (TO KILL)	1	LIQUOR, PERSON UNDER 21 POSSES	1
BURGLARY, UNARMED	1	HARASSMENT, CRIMINAL	2
B&E BUILDING NIGHTTIME FOR FELONY	2	B&E FOR MISDEMEANOR	3
B&E BUILDING DAYTIME FOR FELONY	<u>-</u> 1	SELL / GIFT / GIVE MARIJUANA	2
LARCENY FROM BUILDING	1	FALSE ID INFORMATION, ARRESTEE	1
SHOPLIFTING BY ASPORTATION	1	UNLICENSED OPERATION OF MV	3
	_	ATTACHING NUMBER PLATE NOT ASS	1
B&E VEHICLE/BOAT NIGHTTIME FOR FELONY	1	LICENSE SUSPENDED, OP MV WITH	1
LARCENY OVER \$250	6	REGISTRATION SUSPENDED, OP MV	1
LARCENY UNDER \$250	8	LEAVE SCENE OF PROPERTY DAMAGE	3
FORGERY OF CHECK	4	NEGLIGENT OPERATION OF MOTOR V	1
UTTER FALSE CHECK	4	UNINSURED MOTOR VEHICLE	2
LARCENY OVER \$1200 BY FALSE PR	1	UNREGISTERED MOTOR VEHICLE	1
CREDIT CARD FRAUD UNDER \$1200	2	WINDOW OBSTRUCTED/NONTRANSPARE	1
CREDIT CARD, IMPROPER USE	2		
IDENTITY FRAUD	9	Total:	<i>75</i>



Offenses (IBR) By Month



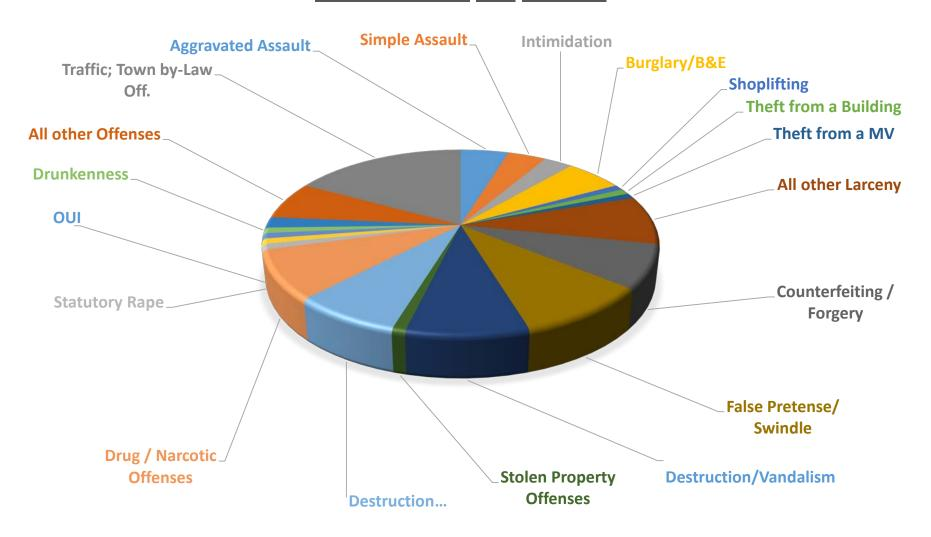
Incident Based Reporting (IBR):	# of Offenses:
Aggravated Assault	5
Simple Assault	4
Intimidation	3
Burglary / Breaking And Entering	6
Shoplifting	1
Theft From Building	1
Theft From Motor Vehicle	1
All Other Larceny	9
Counterfeiting / Forgery	8
False Pretenses / Swindle / Coerce	10
Impersonation	9
Stolen Property Offenses	1
Destruction / Damage / Vandalize	8
Drug / Narcotic Violations	9
Statutory Rape	1
Weapon Law Violations	1
Driving Under The Influence	1
Drunkenness	1
Liquor Law Violations	2
All Other Offenses	7
Traffic, Town By-Law Offenses	18
Total Offenses:	144



Incident Based Reporting



MARCH 2020 IBR GRAPH





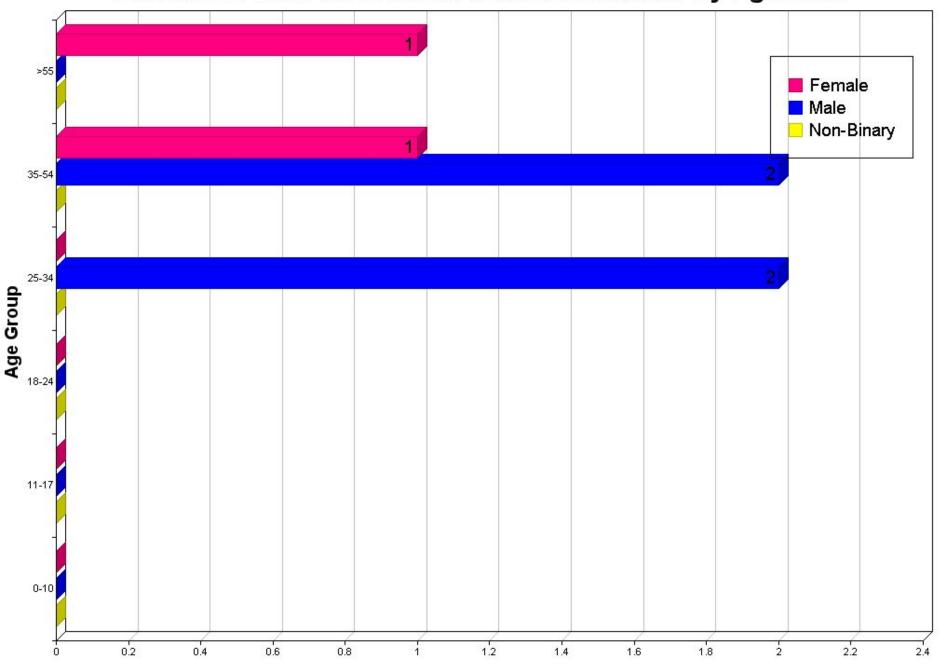
Arrest Totals



On View Arrests Based on Incident/Warrant by Race, Sex, and Age:

	00-10	11-17	18-24	25-34	35-54	> 55	TOTALS	Hispanic
Asian								
Female	0	0	0	0	0	0	0	0
Male	0	0	0	0	0	0	0	0
Unknown	0	0	0	0	0	0	0	0
Black								
Female	0	0	0	0	0	0	0	0
Male	0	0	0	0	0	0	0	0
Unknown	0	0	0	0	0	0	0	0
American Indian/Alaskan Native								
Female	0	0	0	0	0	0	0	0
Male	0	0	0	0	0	0	0	0
Unknown	0	0	0	0	0	0	0	0
Native Hawaiian Or Other Pacific Islander								
Female	0	0	0	0	0	0	0	0
Male	0	0	0	0	0	0	0	0
Unknown	0	0	0	0	0	0	0	0
Unknown								
Female	0	0	0	0	0	0	0	0
Male	0	0	0	0	0	0	0	0
Unknown	0	0	0	0	0	0	0	0
White								
Female	0	0	0	0	1	1	2	0
Male	0	0	0	2	2	0	4	2
Unknown	0	0	0	0	0	0	0	0
Totals:	0	0	0	2	3	1	6	2

Arrests On View & Based on Incident/Warrants By Age / Sex





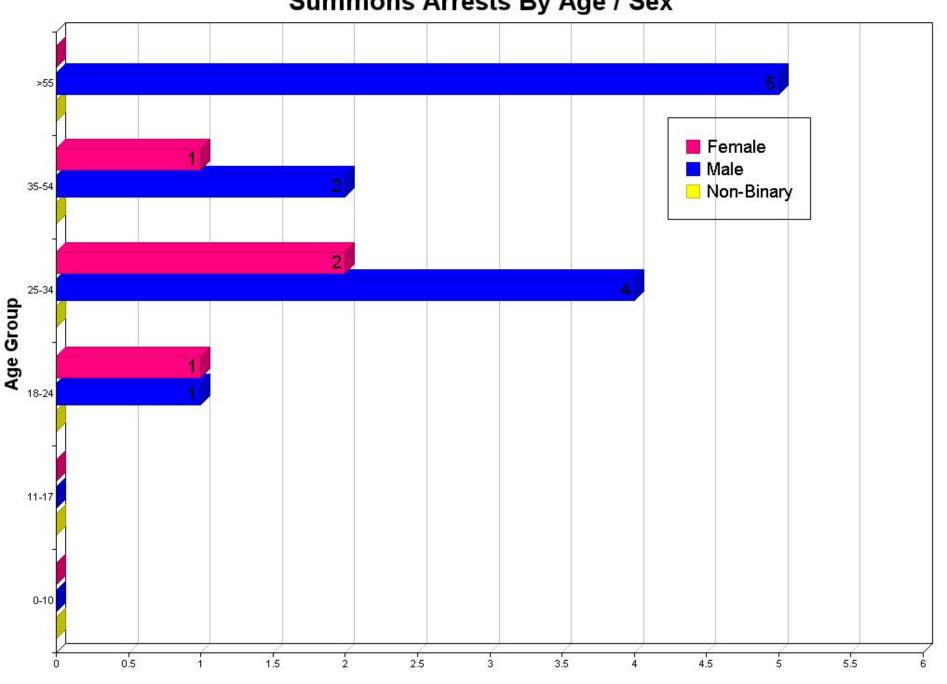
Summons to Court Totals



Summons Arrests by Race, Sex, and Age:

	00-10	11-17	18-24	25-34	35-54	> 55	TOTALS	Hispanic
Asian								-
Female	0	0	0	0	0	0	0	0
Male	0	0	0	0	0	0	0	0
Unknown	0	0	0	0	0	0	0	0
Black								
Female	0	0	0	0	0	0	0	0
Male	0	0	0	0	0	0	0	0
Unknown	0	0	0	0	0	0	0	0
American Indian/Alaskan Native								
Female	0	0	0	0	0	0	0	0
Male	0	0	0	0	0	0	0	0
Unknown	0	0	0	0	0	0	0	0
	-	-					-	-
Native Hawaiian Or Other Pacific Islander								
Female	0	0	0	0	0	0	0	0
Male	0	0	0	0	0	0	0	0
Unknown	0	0	0	0	0	0	0	0
Unknown		_	_	_	_	_	_	
Female	0	0	0	0	0	0	0	0
Male	0	0	0	0	0	0	0	0
Unknown	0	0	0	0	0	0	0	0
White								
Female	0	0	0	0	0	0	0	0
Male	0	0	0	0	0	1	1	0
Unknown	0	0	0	0	0	0	0	0
Totale	0	0	0	0	0	1	1	0
Totals:	U	U	U	U	U	1	1	U

Summons Arrests By Age / Sex





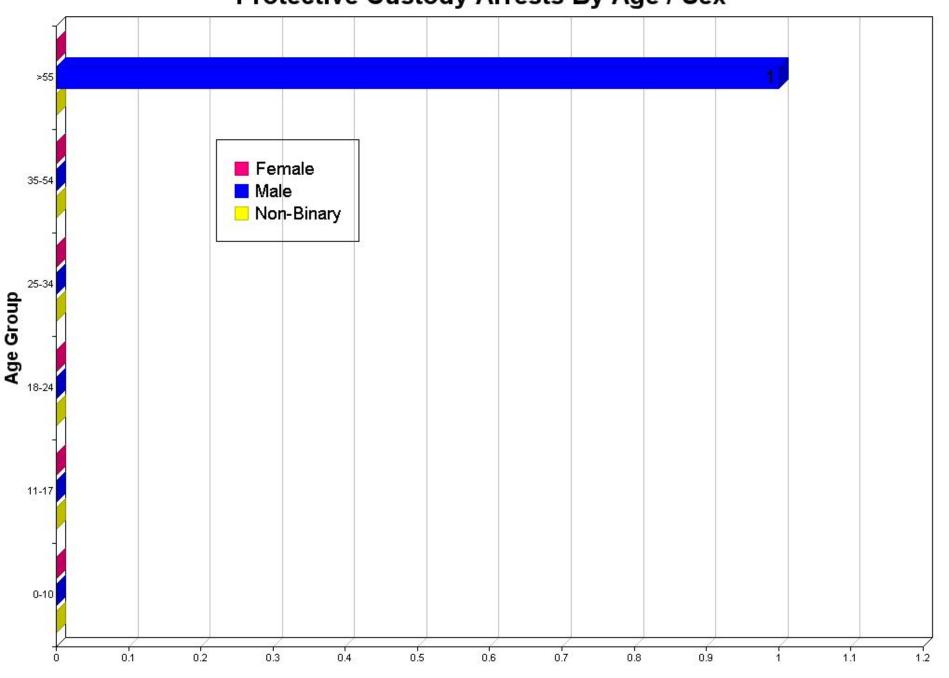
P.C. Arrests By Race, Sex and Age



Protective Custody Arrests by Race, Sex, and Age:

	00-10	11-17	18-24	25-34	35-54	> 55	TOTALS	Hispanic
Asian								•
Female	0	0	0	0	0	0	0	0
Male	0	0	0	0	0	0	0	0
Unknown	0	0	0	0	0	0	0	0
Black								
Female	0	0	0	0	0	0	0	0
Male	0	0	0	0	0	0	0	0
Unknown	0	0	0	0	0	0	0	0
American Indian/Alaskan Native								
Female	0	0	0	0	0	0	0	0
Male	0	0	0	0	0	0	0	0
Unknown	0	0	0	0	0	0	0	0
Native Hawaiian Or Other Pacific Islander								
Female	0	0	0	0	0	0	0	0
Male	0	0	0	0	0	0	0	0
Unknown	0	0	0	0	0	0	0	0
Unknown								
Female	0	0	0	0	0	0	0	0
Male	0	0	0	0	0	0	0	0
Unknown	0	0	0	0	0	0	0	0
White								
Female	0	1	0	0	0	0	1	0
Male	0	0	0	2	0	2	4	0
Unknown	0	0	0	0	0	0	0	0
Totals:	0	1	0	2	0	2	5	0

Protective Custody Arrests By Age / Sex





Property Loss Value By Property Type:



Property Loss Value by Property Type:	<u> Mo</u>	netary Loss:
Alcohol	\$	20.00
Automobiles	\$	3,540.00
Clothes/Furs	\$	113.00
Computer Hardware/Software	\$	2,012.00
Consumable Goods	\$	150.00
Credit/Debit Cards	\$	113.00
Drugs/Narcotics	\$	577.00
Firearms	\$	410.00
Money	\$	106,586.00
Negotiable Instruments	\$	26,277.00
Purses/Handbags/Wallets	\$	10.00
Radios/Tvs/Vcrs	\$	200.00
Structures-Single Occupancy Dwellings	\$	10.00
Structures-Other	\$	3.00
Tools	\$	16,007.00
Vehicle Parts/Accessories	\$	20.00
Building Materials	\$	1,224.00
Firearm Accessories	\$	190.00
Identity Documents	\$	22.00
Identity-Intangible	\$	25.00
Metals , Non-Precious	\$	11,200.00
Other	\$	992.00
Weapons-Other(Knives, Swords, Etc)	\$	10.00
Total Monetary Loss:	5	169.711.00







Type of Weapon Used in Offenses:	Occurrence (s):	Percentage:		
Handgun	1	0.90%		
Knife/Cutting Instrument	2	1.90%		
Blunt Object	1	0.90%		
Personal Weapons (Hands/Feet/Etc)	6	5.70%		
None	96	90.60%		
Total Occurances:	106	100%		



Crash Locations:



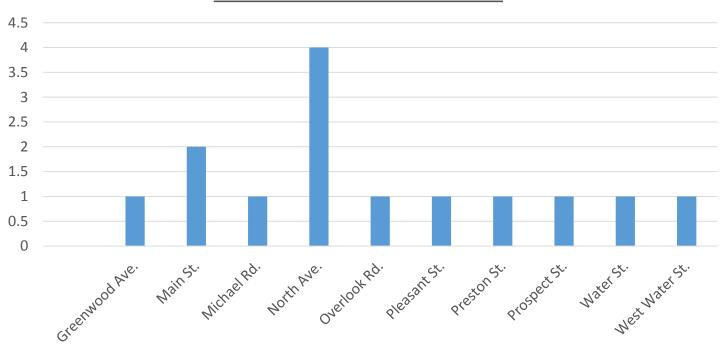
Street/Location:	<u>Injuries:</u>	<u>Fatalities:</u>	OUI Involved:	<u>Pedestrian:</u>	Bicyclists:	# of Accidents:
GREENWOOD AVE	0	0	0	0	0	1
MAIN ST	0	0	0	0	0	2
MICHAEL RD	0	0	0	0	0	1
NORTH AVE	0	0	0	0	0	4
OVERLOOK RD	0	0	0	0	0	1
PLEASANT ST	0	0	0	0	0	1
PRESTON ST	0	0	0	0	0	1
PROSPECT ST	0	0	0	0	0	1
WATER ST	1	0	0	0	0	1
WEST WATER ST	0	0	0	0	0	1
<u>Totals:</u>	<u>1</u>	<u>0</u>	<u>0</u>	<u>0</u>	<u>0</u>	<u>14</u>



CRASH LOCATION GRAPH:



Crash Locations March 2020

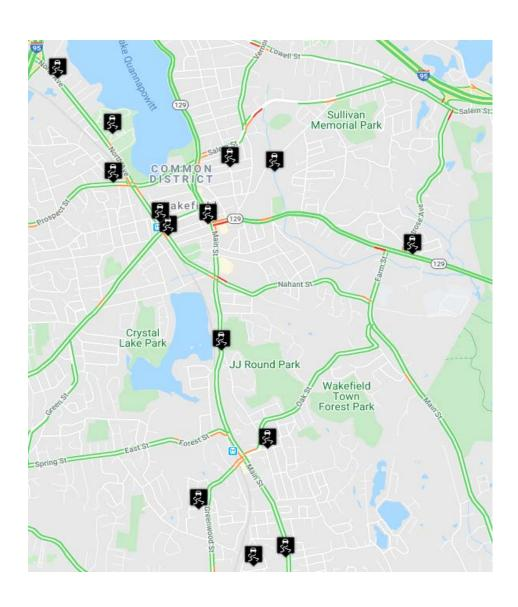


■ Crash Locations March 2020



CRASH LOCATION MAP:







Motor Vehicle Violations:



<u>State Law:</u>	<u>Fine Total:</u>	<u>Civil:</u>	Warnings:	<u>Arrests:</u>	<u>Criminal:</u>	<u>Totals:</u>
540CMR2207	\$ -	0	0	0	1	1
89 / 2	\$ 105.00	1	0	0	0	1
89 / 4A	\$ -	0	2	0	0	2
89 / 8	\$ 40.00	2	6	0	0	8
89 / 9	\$ 105.00	1	2	0	0	3
90 / 10	\$ -	0	0	0	3	3
90 / 11	\$ -	3	4	0	0	7
90 / 13B	\$ -	0	3	0	0	3
90 / 17	\$ 410.00	2	1	0	0	3
90 / 18	\$ 575.00	4	11	0	2	17
90 / 20	\$ 30.00	1	5	0	0	6
90 / 23	\$ -	0	0	0	3	3
90 / 24	\$ -	0	0	2	1	3
90 / 241	\$ -	0	0	0	1	1
90 / 34J	\$ -	0	0	0	2	2
90 / 6	\$ -	0	2	0	0	2
90 / 7	\$ -	0	5	0	0	5
90/9	\$ 105.00	2	2	0	1	5
90 / 9D	\$ -	0	0	0	1	1
Totals:	\$ 1,370.00	<i>16</i>	43	2	<i>15</i>	<i>76</i>



Citation Statistics:



Citation Type:

Arrest:	1	2.0%
Civil:	9	17.6%
Complaint:	6	11.8%
Warning:	35	68.6%
Method of Measurement:		
Speed measured by Radar:	19	37.3%
Speed Not Measured:	32	62.7%
Accident Occurred:	0	0.0%

Average speed (charged): 48MPH
Average speed limit: 29MPH

Average MPH over speed limit: 19MPH

Total Citations Issued: 51



Citation Map:



